

## **GROWING A WORLD CLASS DEPOSIT IN A WORLD CLASS REGION**

**INVESTOR PRESENTATION** 

August 2022



- The material in this presentation ("Material") has been prepared by Amani Gold Limited ("ANL" or "the Company"). It contains general information about the Company's activities current as at the date of the Material. The information is provided in summary form and does not purport to be complete.
- The Material" is not and does not constitute an offer, invitation or recommendation to subscribe for, or purchase securities in ANL nor does it form the basis of any contract or commitment.
- This Material is not a prospectus, product disclosure document or other offering document under Australian law or under any other law. It has been prepared for information purposes only. This Material contains general summary information and does not take into account the investment objectives, financial situation and particular needs of any individual investor. It is not financial product advice and investors should obtain their own independent advice from qualified financial advisors having regard to their objectives, financial situation and needs. The Company nor any of their related bodies corporate is licensed to provide financial product advice.
- ANL, its directors, employees, agents and consultants, shall have no liability including liability to any person by reason of negligence or negligent misstatement, for any statements, opinions, information or matters, express or implied, arising out of, contained in or derived from, or for any omissions from this Material except liability under statute that cannot be excluded.
- Statements contained in this Material, particularly those regarding possible or assumed future performance, costs, dividends, production level or rates, prices, resources, reserves or potential growth of ANL, industry growth or other trend projections are, or may be, forward looking statements. Such statements relate to future events and expectations and, as such, involve known and unknown risks and uncertainties and are not a guarantee of future performance. Actual results and developments may differ materially from those expressed or implied by these forward looking statements depending on a variety of factors.

### Competent Person's Statement – Exploration Results

The information in this report that relates to exploration results is based on, and fairly represents information and supporting documentation prepared by Mr Ross Corben, a Competent Person who is a fellow of the Australasian Institute of Mining and Metallurgy. Mr Corben is an independent consultant. He has sufficient experience that is relevant to the style of mineralisation and type of deposits under consideration and to the activity being undertaken to qualify as a Competent Person as defined in the 2012 Edition of the "Australasian Code for Reporting of Exploration Results, Mineral Resource and Ore Reserves". Mr Corben takes responsibility for the drill hole data that underpins the Mineral Resource estimate. Mr Corben consents to the inclusion in this report of the matters based on his information in the form and context in which it appears.

### Competent Person's Statement – Mineral Resource Estimate

The information in this Report that relates to Mineral Resource Estimates for the Kebigada deposit is based on information compiled by Mr. Arnold van der Heyden, who is a Member and Chartered Professional (Geology) of the Australian Institute of Mining and Metallurgy and Managing Director of H&S Consultants Pty Ltd and released on the ASX Platform on 19 March 2020. Mr. van der Heyden has sufficient experience relevant to the style of mineralisation and type of deposit under consideration and to the activity being undertaken to qualify as a Competent Person as defined in the 2012 Edition of the 'Australasian Code for Reporting of Exploration Results, Mineral Resources and Ore Reserves' (JORC Code). Mr. van der Heyden consents to the inclusion in this report of the matters based on the information in the form and context in which it appears.

The Company confirms that it is not aware of any new information or data that materially affects the information included in the original market announcements and, in the case of estimates of Mineral Resources, that all material assumptions and technical parameters underpinning the estimates in the original market announcements continue to apply and have not materially changed. The Company confirms that the form and context in which the competent persons findings have not been materially modified from the original announcement.

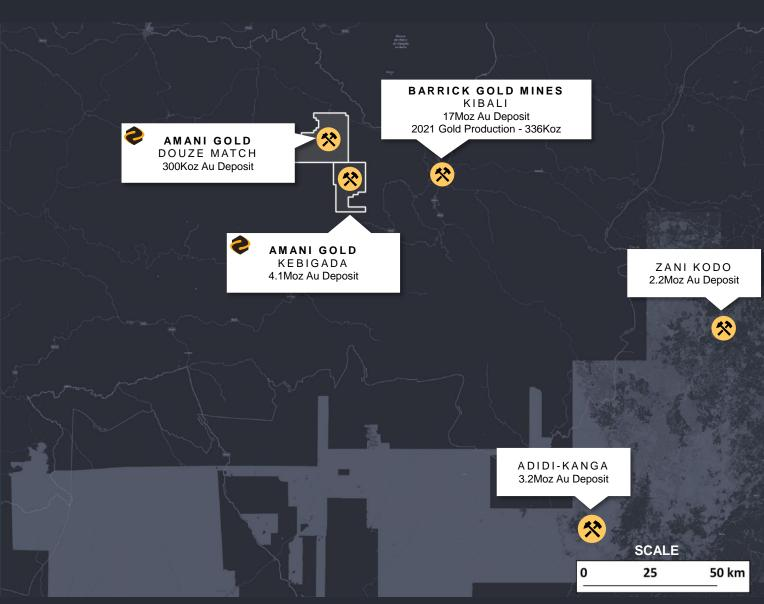


## A WORLD CLASS PROJECT REGION

#### KILO-MOTO GREENSTONE BELT



- ✓ Amani holds two Exploitation Licences in the Haut Uele province of the DRC.
- ✓ Joint-venture with DRC state owned company SOKIMO.
- ✓ Located on the Kilo-Moto greenstone belt.
- ✓ Belt is substantially under explored.
- ✓ Hosted on the same complex as the 17Moz Barrick Gold Kibali deposit in production just 35km away.





# KEBIGADA - A 4.1 Moz GOLD DEPOSIT



<sup>&</sup>lt;sup>1</sup> Drone Photo of the Kebigada Deposit



# KEBIGADA - A 4.1Moz GOLD DEPOSIT

#### **KEBIGADA RESOURCE ESTIMATE**

(0.5 g/t Au cut-off)

CLASSIFICATION	TONNES (Mt)	GRADE (g/t)	CONTINUED METAL (Moz)
Indicated	69	1.09	2.4
Inferred	54	0.95	1.7
Total	124	1.03	4.1

(significant figures do not imply precision and rounding may occur in totals)

### **Resource Calculation**

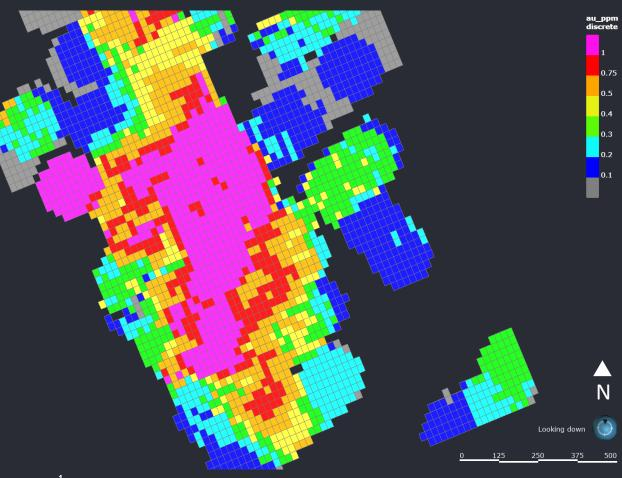
- ✓ Maiden Resource calculated by MSA in 2017 with a US\$1500/oz pit shell.
- ✓ This resource was updated to 4.1Moz Au in 2020 by Helman & Schofield Consultants.

### **Kebigada Deposit**

- √ NW-SE trending Sub-vertical vein/dyke model
- High-grade dilational jog (Purple) at the center of the ore zone.

### Significant resource growth potential

- ✓ Deposit is open in all directions and at depth.
- 9,560m RC and diamond drilling aims to test grade continuity in the and test high grade satellite deposits.



<sup>1</sup> For further information please see ASX Announcement "Kebigada Mineral Resource Estimate Exceeds 4Moz Gold Milestone"



## 2022 DIAMOND DRILLING CAMPAIGN

### **Diamond Drill Program at Kebigada**

- √ 3,500m of drilling at 4.1Moz Kebigada deposit.
- √ 8 diamond drill holes for a total of 3,500 meters across the Kebigada Central Ore Body (COB) and Kebigada Eastern Ore Body (EOB).
- √ 7 of 8 diamond holes completed.
- ✓ Assay yet to be received for final two holes (GRDD042 and GRDD043).
- ✓ Results from Recent Drilling:¹

GRDD036 – <u>305.0m@1.18g/t from Surface</u>

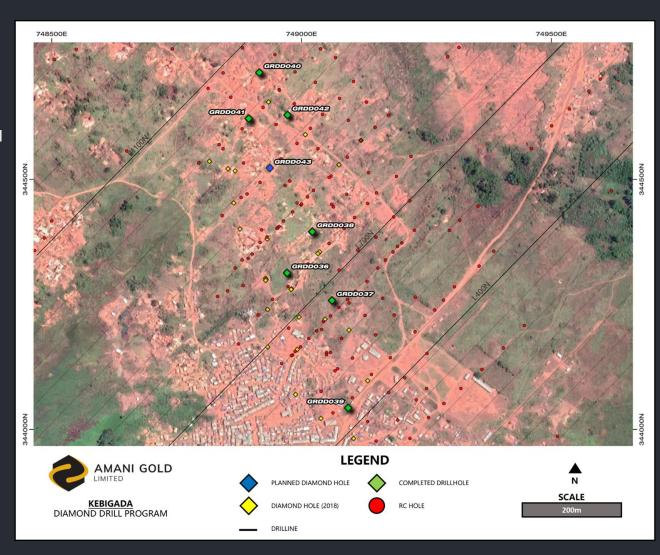
GRDD037 - 201.0m@0.97g/t Au from Surface

GRDD038 - 60.00m@1.28g/t Au from Surface

GRDD039 - 59.99m@2.35g/t Au from 98.86m

GRDD040 - 400.8m@0.43g/t Au from Surface

GRDD041 - 468.0m@0.43g/t Au from Surface



<sup>1</sup> For further information see ASX Announcements:

<sup>&</sup>quot;Drillhole Confirms Broad Gold Mineralization at Kebigada" dated 28 February 2022

<sup>&</sup>quot;Drillhole GRDD037 Confirms Broad Gold Mineralization" dated 19 April 2022

<sup>&</sup>quot;High Grade Gold Intersected in Kebigada Diamond Drilling dated 3 June 2022

<sup>&</sup>quot;Extensive Gold Mineralization Confirmed in Kebigada Diamond Drilling" dated 8 August 2022

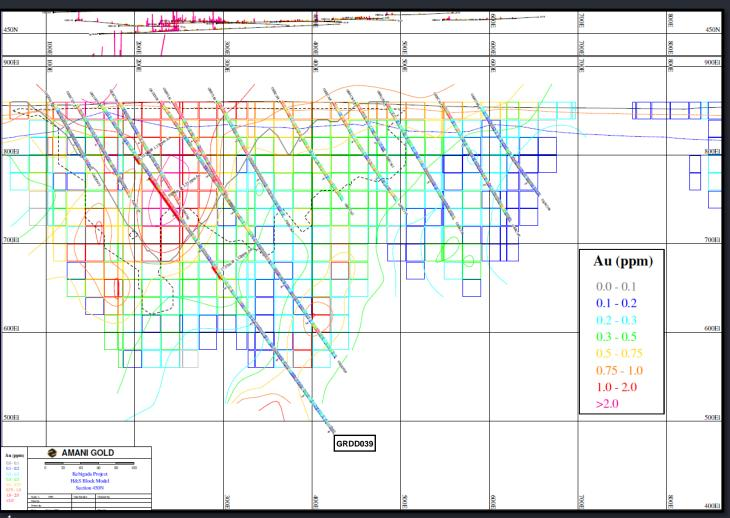


## DIAMOND DRILLING - GRDD039

Intersected 59.99m @ 2.35g/t Au from 69.86m.

✓ Significant assays included:

SIGNIFICANT INTERCEPTS <sup>1,2</sup>					
Hole ID	From (m)	To (m)	Interval (m)	Gold Grade (g/t)	
GRDD039	69.50	80	10.50	1.17	
GRDD039	69.86	158.85	59.99	2.35	
Including	103.88	107.28	3.40	8.85	
	142.23	155.85	13.62	3.20	
GRDD039	222.00	239.53	17.53	0.69	



<sup>1</sup> For further information on the 2017 MSA Pit Shell Please see ASX Announcement "2.3 million ounce Maiden Mineral Resource estimate at Kebigada, Giro Gold Project" and for the 2020 HS&C Resource please see ASX Announcement "Kebigada Mineral Resource Estimate Exceeds 4Moz Gold Milestone"

Intercepts calculated on an interval weighted average basis.
For Further Information please see ASX Announcement titled "High Grade Gold Intersected in Kebigada Diamond Drilling" dated 3 June 2022.

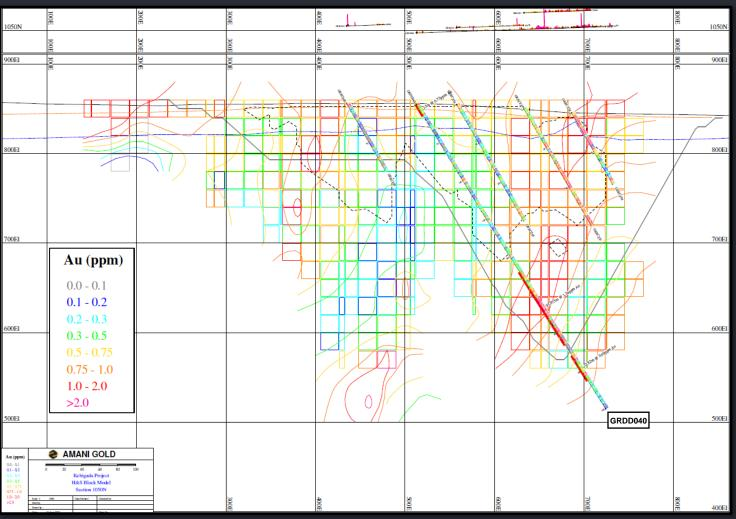


## DIAMOND DRILLING - GRDD040

Intersected 400.8m @ 0.57g/t Au intersected from surface.

✓ Significant assays included:

SIGNIFICANT INTERCEPTS1					
Hole ID	From (m)	To (m)	Interval (m)	Gold Grade (g/t)	
GRDD040	0	400.8	400.8	0.57	
Including	0	15	15	0.72	
	220.01	315.90	95.88	1.24	
	330.30	363.12	32.82	0.69	



<sup>1</sup> For further information on the 2017 MSA Pit Shell Please see ASX Announcement "2.3 million ounce Maiden Mineral Resource estimate at Kebigada, Giro Gold Project" and for the 2020 HS&C Resource please see ASX Announcement "Kebigada Mineral Resource Estimate Exceeds 4Moz Gold Milestone"

Intercepts calculated on an interval weighted average basis.
For Further Information please see ASX Announcement titled "Extensive Gold Mineralisation Confirmed in Kebigada Diamond Drilling" dated 8 August 2022.



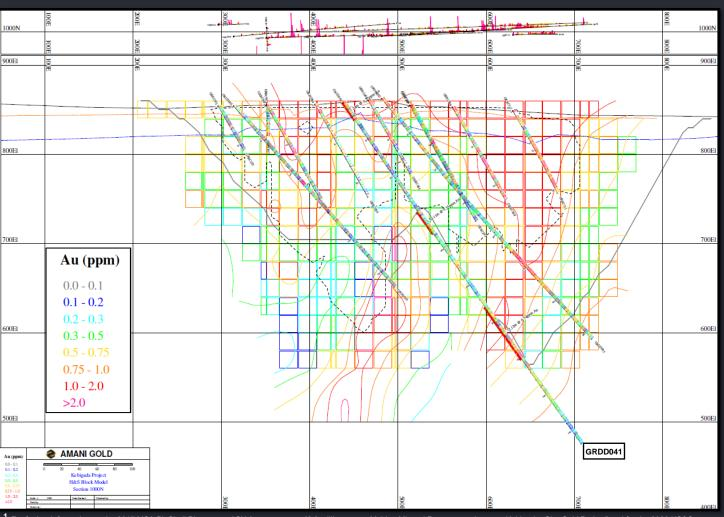
## DIAMOND DRILLING - GRDD041

### Intersected 468m @ 0.43g/t Au from surface.

✓ Significant assays included:

SIGNIFICANT INTERCEPTS <sup>1</sup>					
Hole ID	From (m)	To (m)	Interval (m)	Gold Grade (g/t)	
GRDD041	0	468	468	0.43	
Including	0	24	24	0.77	
	148.97	179.08	30.11	0.53	
	279.92	352.04	72.12	0.74	

<sup>1</sup> Intercepts calculated on an interval weighted average basis.



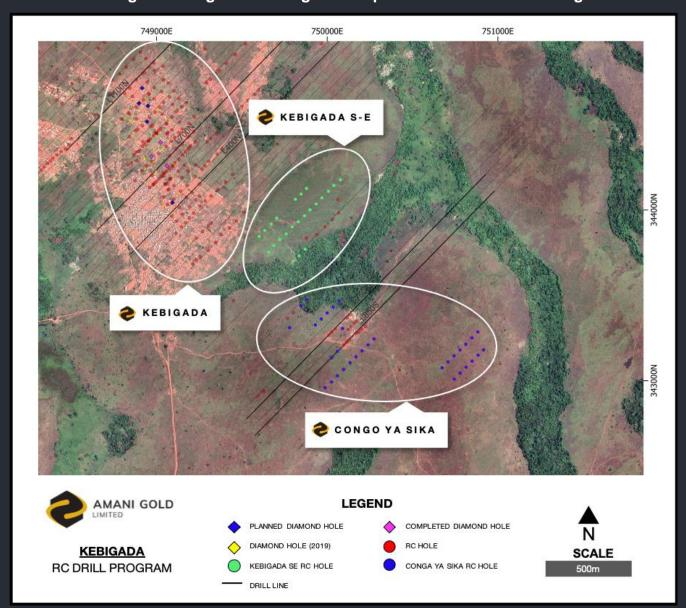
<sup>1</sup> For further information on the 2017 MSA Pit Shell Please see ASX Announcement "2.3 million ounce Maiden Mineral Resource estimate at Kebigada, Giro Gold Project" and for the 2020 HS&C Resource please see ASX Announcement "Kebigada Mineral Resource Estimate Exceeds 4Moz Gold Milestone"

<sup>2</sup> For Further Information please see ASX Announcement titled "Extensive Gold Mineralisation Confirmed in Kebigada Diamond Drilling" dated 8 August 2022.



## 2022 RC DRILLING CAMPAIGN

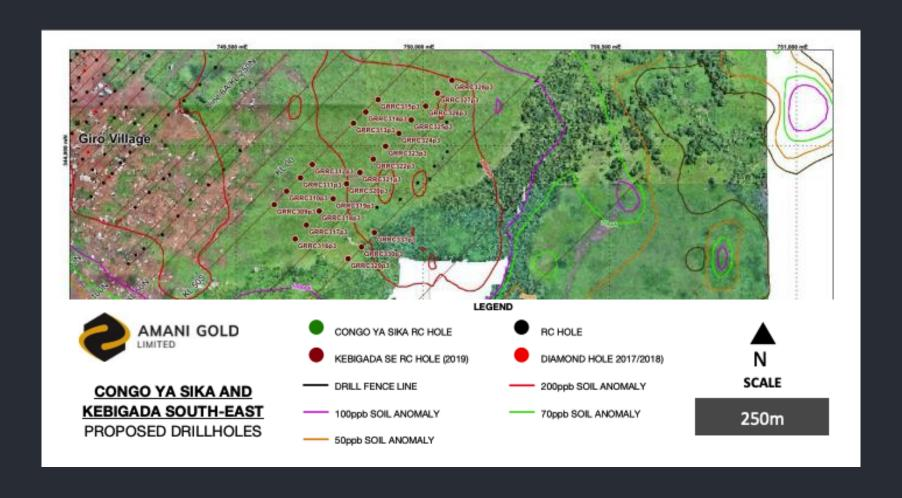
RC Drill Program at High Grade Regional Deposits to Commence in August 2022





# 2022 RC DRILLING - KEBIGADA SOUTH-EAST

✓ Drilling to target a high chargeability, low resistivity IP anomaly coupled with an in situ >200ppb soil anomaly.





# 2022 RC DRILLING - CONGO YA SIKA

### Congo Ya Sika

- Targeting northern and southern extensions of the high grade prospect. Previous high grade drill results include:
  - GRRC250: 6m @ 5.80g/t Au from 6m including 3m @ 10.9g/t Au from 9m
  - GRRC254: 14m @ 5.12g/t Au from 37m including 4m @ 16.15g/t Au from 37m
  - GRRC297: 3m @ 42.11g/t Au from 10m including 2m @ 62.65g/t Au from 10m

